Missing Pieces: How the FCC's Broadband Map Misrepresents Public Libraries

By Colin Rhinesmith, Ph.D.¹

Abstract

The Federal Communications Commission (FCC) recently released a "pre-production" draft of their National Broadband Map in an effort to provide more precise details about where internet service does and does not exist in individual locations across the U.S. While much attention has been paid to how the map represents broadband service for individual households, there is much less understanding among the general public with regards to how the map represents individual community anchor institutions, such as public schools, libraries, and hospitals. In an effort to address this gap in public understanding, and to help contribute to improving the FCC's Broadband Map overall, this paper presents findings from a study of 200 public libraries in 20 states across the U.S. to gain a better understanding of the following: (1) whether public libraries are classified as "broadband serviceable" or not; (2) whether public library buildings are classified as "residential" or not; and (3) the level of service that public library buildings receive in individual locations. The findings from this study raise important questions about whether the FCC's current process allows for public challenges to correct these mis-classifications. Recommendations are provided at the end of this report to help ensure that the map helps to address the broadband needs of community anchor institutions across the country.

Methodology

This section describes the overall approach and methods used for the study. This includes a description of the public library sample used in the research, which is drawn from the Institute of Museum and Library Services 2020 Public Library Survey (PLS) data, as well as how the FCC's Broadband Map was used in the research.

Library Sample

In deciding on a sample of libraries for the study, I downloaded the Institute of Museum and Library Services (IMLS) 2020 Public Library Survey² data and randomly selected 20 states that are included in this data set. The states selected include: California, Connecticut, Colorado, Florida, Georgia, Hawaii, Illinois, Jersey, Louisiana, Massachusetts, Michigan, Minnesota, New Mexico, Nevada, North Carolina, Pennsylvania, Texas, Virginia, Washington, and West Virginia.

After selecting these 20 states, I then used the IMLS data to select individual locations for 10 public libraries in each state for a total of 200 libraries that were included in this study. For the library selection process, I randomly selected roughly every 10th library listed in the IMLS data for each state, except for Hawaii, Nevada, and New Mexico. For these 3 states, I randomly

¹ Dr. Colin Rhinesmith is the Founder and Director of the Digital Equity Research Center at the Metropolitan New York Library Council. <u>https://dercenter.org/</u>

² <u>https://www.imls.gov/research-evaluation/data-collection/public-libraries-survey</u>

selected roughly every fifth library in the IMLS data set, because there were not as many public library locations available in the data set as the other states.

Using the FCC Broadband Map Data

After compiling a list of 200 public libraries, which were randomly selected from the IMLS Public Library Survey data, I began manually entering the addresses from the IMLS data into the FCC's Broadband Map. In looking at the results of each search, I was particularly interested in collecting the following information for each public library:

- Broadband "status" (e.g., "served" or "not a serviceable location")
- Broadband "type" (e.g., "Residential" or "Business")
- Broadband "speed" (e.g., "25/3 Mbps or greater")
- "Building type" (e.g., "Residential" or "Community Anchor Institution")
- "Location ID" (i.e., as the FCC describes, "the unique identifier for the broadband serviceable fabric location").

In collecting data on the broadband "status" of individual public library building "types," I paid particular attention to the following color indicators as described by the FCC:

- <u>"Green</u> locations have internet services available to them, based on information reported by an ISP.
- **<u>Red</u>** locations have no reported internet services available.
- **Gray** locations represent buildings or structures that are not likely to use the broadband internet access services typically sold to homes and small businesses (they typically use special commercial-grade broadband services)."³

In addition to collecting these data for each of the 200 public library locations, I also noted whether buildings had more than one broadband "status" or building "type" at each location. Appendix I includes a full list of the data used (IMLS) and gathered from the FCC's Broadband Map.

Results

In this section, I describe three main areas of focus with regard to the findings of this study. These include the following: (1) "broadband status" of individual public library locations on the map; (2) "building type" indicated for each public library location on the map; and (3) several additional problems that I discovered when searching for information about public libraries, as community anchor institutions, using the FCC's Broadband Map.

³

https://help.bdc.fcc.gov/hc/en-us/articles/10467446103579-How-to-Use-the-FCC-s-National-Broadband-Map

Public Library Location Broadband "Status"

This section provides an overview of how the FCC describes the "Status" of broadband service at each of the 200 public library locations that were selected for the study.

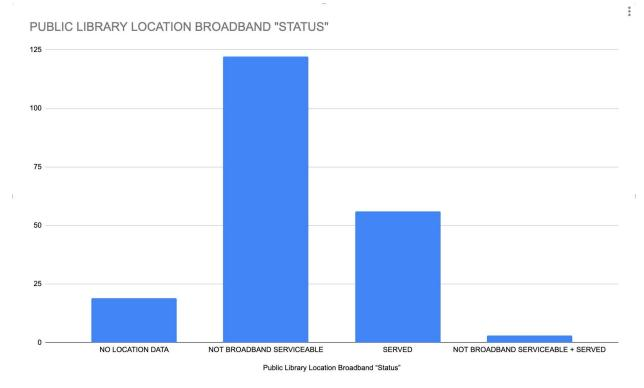


Figure 1. Public library location broadband "Status"

Served. The FCC describes locations that are "Served," or green colored location points on the map, as locations that "have internet services available to them, based on information reported by an ISP."⁴ See Figure 2 below for an example of a public library that was classified as "Served" and "Residential."

⁴

https://help.bdc.fcc.gov/hc/en-us/articles/10467446103579-How-to-Use-the-FCC-s-National-Broadband-Map

FC	Federal Communications Commission	FCC Nation	al Broadba	nd Map		AT >		XX		\mathbf{x}	P/S
Home	Location Summary	Provider Detail	Area Summary	Data Download	About						
+	409 N DE	ONATE PSO ESPA	NOLA, NM 875	32		Fixed Bro	adband Mobile Broa	adband			
•						Selected Lo	cation				0
						ESPANOL	DNATE PSO A, NM 87532 ved Residential Unit C	iount: 3	l	ocation (Challenge
				V	/aldez Park	Broadban Type Technolog Speed Data As Of	Residential y Any Technology 25/3 Mbps or greater				۵
						Residentia	Business		A	vailability	/ Challenge
						Provider		Technology	Down (Mbps)	Up (Mbps)	Chall.
						ATN Inte	rnational, Inc.	Licensed Fixed Wireless	0.2	0.2	
						Hughes	Network Systems, LLC	GSO Satellite	25	3	
			•			NMsurf,	Inc.	Unlicensed Fixed Wireless	25	7	
NPa		Española Pu	blie Library			Space Ex	ploration Holdings, LLC	NGSO Satellite	100	10	
N Paseo de Oñate		Richard Luc	ero Center			► T-Mobile	USA, Inc.	Licensed Fixed Wireless	100	20	
nate											
	N paseo de Oñate										
Zoom Lev	rel: 18.00					Map Legen Coverage	available				
Omepbe	P	ee la		© Mapbox © OpenStree	etMap Improve this ma	 Not a ma 	not available ss market location				

Figure 2. Example of a public library that is classified as "Served" and "Residential"

28% of public library locations, using the IMLS data for this study, were classified as "Served" on the FCC's Broadband Map. Not only were these libraries mis-classified as "residential," but they are also described as "served" even though they do not have gigabit service that is called for in the Infrastructure Investment and Jobs Act (IIJA).⁵

Not Broadband Serviceable. The FCC describes locations that are "not broadband serviceable," or the gray colored location points on the map, as locations that "represent

⁵ <u>https://www.congress.gov/bill/117th-congress/house-bill/3684/text</u>

buildings or structures that are not likely to use the broadband internet access services typically sold to homes and small businesses."⁶ See Figure 3 below as an example.

FC	Feder Comr Comr	mail munications FCC National Broadband Map	
Home	Loca	ation Summary Provider Detail Area Summary Data Download Abo	bout
+		2225 FISHERMAN BAY RD LOPEZ ISLAND, WA 98261	Fixed Broadband Mobile Broadband
*	P2	•	Selected Location ()
	an Bay F		2225 FISHERMAN BAY RD Location Challenge LOPEZ ISLAND, WA 98261
\$	Fisherman Bay Rd		Location is not broadband serviceable and does/would not subscribe to a mass market service.
	LL.	•	Broadband 🌣
			Type Residential Technology Any Technology
	Rd		Speed 25/3 Mbps or greater Data As Of Jun 30, 2022 (Last Updated: 11/17/22)
	Fisherman Bay Rd		
	sherm		
	ïĒ		
	Fisherman Bay Rd	Q Lopez Library	
	ר Bay R		
	٩.	Hummel Lake Rd	
	P		
	n Bay R		
Garage	Fisherman Bay Rd	•	
	Fis		
705-1	4.49.0		Map Legend Coverage available
Zoom Leve			Coverage not available Not a mark market location
Junelano	~ P	© Mapbox © OpenStreetMap In	Improve this map

Figure 3. Example of a public library that is classified as "not broadband serviceable"

This category of broadband "status" was most prevalent for public library locations on the FCC's Broadband Map. 61% of public library locations used in this study were classified as "not broadband serviceable." These same building types were also described as "Community Anchor Institutions" (which appeared after clicking on the "Mobile Broadband" tab and on a separate pop-up window after clicking on the "Location Challenge" button). The Map assumes that these

⁶

https://help.bdc.fcc.gov/hc/en-us/articles/10467446103579-How-to-Use-the-FCC-s-National-Broadband-Map

locations subscribe to a commercial-grade service even though there are no data to suggest this classification is accurate.

No Location Data. A much smaller percentage of public libraries (10%) had no location data at all. In other words, there was simply no dot at the location where the public library was located. I used Google Maps, as well as the public library's websites, to confirm the address for each public library location. Figure 4 provides an example of this type of classification for one of several public libraries on the map, most notably in Hawaii.

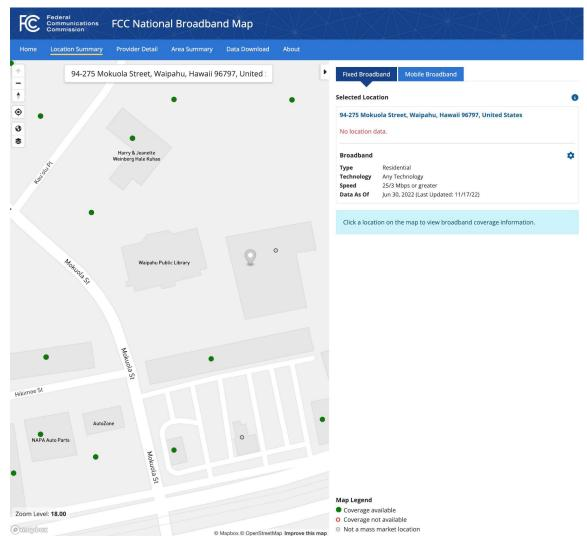


Figure 4. Example of a public library location where "no location data" are available.

The example in Figure 4 shows that not all public library buildings are represented accurately on the map. Not having any location data available is another case where the FCC's Broadband Map fails to represent public libraries as community anchor institutions.

Not Broadband Serviceable + Served. The fourth category of public library location broadband "Status" includes locations where the public library building is marked with both gray ("Not a mass market location" or "not broadband serviceable") and green ("Coverage available" or "Served") dots on the map. Figure 5 shows an example of one of the 3 public library buildings in this category that were discovered in this study's small sample.

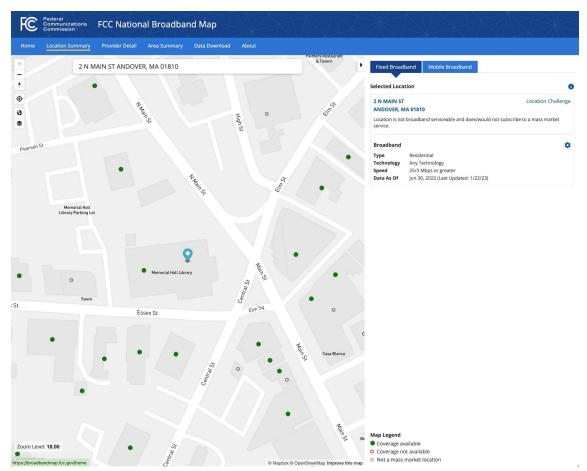


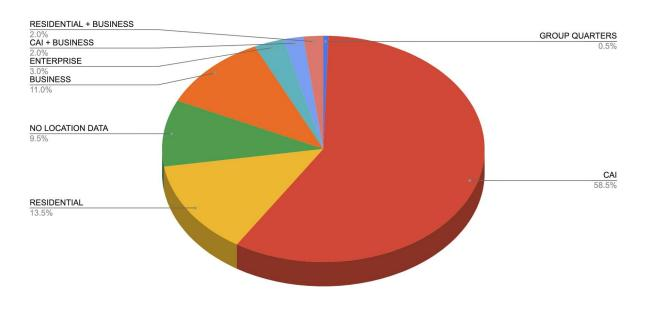
Figure 4. Example of a public library location that is "not broadband serviceable" and "served"

This category may represent buildings with two different types of public library connections, one that does not subscribe to a mass market service (i.e., not broadband serviceable) and business (i.e., served) internet service. The fact that these two categories of service appeared on the map together raise important questions regarding whether the FCC's Broadband Map accurately represents different levels of internet service (e.g., wired and wireless) available at community anchor institutions across the U.S.

Public Library Location "Building Type"

This section provides an overview of how the FCC describes the "Building Type" at each of the 200 public library locations that were selected for the study. Figure 5 shows each of these

building type classifications that appeared in the FCC's Broadband Map search results using the addresses from the IMLS Public Library Survey data.



PUBLIC LIBRARY LOCATION BUILDING TYPE

Figure 5. Public library location "building types"

As Figure 5 indicates, 8 different "building types" were found for the 200 public library addresses used for this study. The largest percentage (60%) of public libraries were classified as Community Anchor Institutions or "CAI." The next largest category of building types were classified as "Residential" (14%) followed by "Business" (11%). Unfortunately, 10% of all public library locations on the FCC's Broadband Map had no location data available at all. Therefore, it was impossible to know how the public libraries in these locations might have been classified with regards to their building type and the level of internet service available to them.

The other four categories of building types were either classified as "Enterprise" (3%), both "Community Anchor Institution" and "Business" (2%), both "Residential" and "Business" (2%), and "Group Quarters" (.5%), which the FCC defines as "housing units."⁷ These were much smaller numbers of libraries found in these last three categories.

⁷ https://docs.fcc.gov/public/attachments/FCC-21-20A1.pdf

Additional Problems

There were also several other problems with the FCC's Broadband Map with regard to how it describes the "Type" and "Speed" of broadband service available at each public library building location. There were also unfortunate discrepancies between the exact addresses for each public library building and the location IDs that the map uses to identify the specific location of each public library, or community anchor institution, on the map. These additional problems are further described below.

Broadband Type. All of the locations marked as "Community Anchor Institutions" were classified as either "Residential" or "Business" (e.g., see West Virginia's public libraries) in the selected location "Broadband Type." This was not necessarily helpful for gaining a better understanding of the actual broadband "Service", "Technology", and "Speeds" available at each CAI location. The FCC map should add a "Community Anchor Institution" category to its initial summary page without having to click on the "Location Challenge" or "Mobile Broadband" button, which shows this "Building Type" for those classified as community anchor institutions.

Broadband Speed. While all public library building locations were classified as having "25/3 Mbps or greater" speeds, it was much less clear what the maximum advertised speeds were at each location, particularly for those marked as "not broadband serviceable." In other words, while it was positive to see that the majority (54%) of public libraries were classified as "Community Anchor Institutions" on the FCC's Broadband Map, "broadband data were unavailable" for CAIs with regards to internet service provider and maximum advertised speed at each location.

Location ID. Those interested in finding the location of public libraries on the FCC's map need to have the "Location ID" to get an accurate location on the map. Neither the building location address or name of the library were often sufficient enough to locate the exact location of each public library building on the map. In other words, those interested in finding public libraries on the FCC's Map really need to have access to their Location IDs. This also means that Location IDs all need to accurately represent the public library, or other community anchor institution, building location.

Recommendations

Based on the findings from this study's snapshot of 200 public libraries in 20 states across the country, several recommendations are now offered to help improve the FCC's Broadband Map.

• **Provide evidence to support CAI "not broadband serviceable" category.** The Map should not classify CAIs as "not broadband serviceable" unless there is evidence that they do in fact purchase "commercial service."

- Add a "Served" category for CAIs. The Map should classify CAIs as "Served" only if they have gigabit level service. As Title IV of the IIJA states, "ensure that the proposed middle mile broadband network will be capable of providing broadband to an anchor institution at a speed of not less than 1 gigabit per second for downloads; and 1 gigabit per second for uploads to an anchor institution." A "Served" category for CAIs on the Map can help clarify where the middle mile network is serving the CAI and where these networks still need to be addressed.
- Add broadband "Provider" data for all CAIs. One way to address the first recommendation is to add a list of internet service providers to the map for each of the "Community Anchor Institution" building types. Similar to the list of "Residential" and "Business" locations that are served by internet service providers on the map, "Community Anchor Institutions" should also be included in this list of locations served by internet service "Providers," and should include "Technology" type and maximum advertised upload and download speeds.
- Fix "No Location Data" errors. As the examples in this study showed, there are several cases where public libraries are not represented on the map. This is because "No Location Data" exist for these community anchor institutions. As seen in the example of the Waipahu Public Library and several others in Hawaii alone, these obvious errors need to be fixed, not just challenged.
- Make "Location IDs" available for all CAI Buildings. Even in this small sample of 200 public library buildings, there were several discrepancies between the addresses of the public library buildings and the location IDs associated with them. The FCC should make Location IDs available for all community anchor institutions, and allow people to search the map by location ID, which would make it easier to more accurately locate CAIs on the map, as well as when using the data outside the FCC's map. At the very least, the FCC should make sure that addresses and location IDs are more accurately aligned.
- Add "Community Anchor Institution" to "Broadband Type." The FCC should also add a new category for "Community Anchor Institution" to the "Broadband Type" for each "Selected Location" on the map. This would help update the type of service from "Residential" or "Business," which it currently reads to more accurately reflect the actual type of broadband service provided at each CAI location.
- Utilize the IMLS Public Library Survey data. The FCC should utilize the U.S. Institute of Museum and Library Services' Public Library Survey dataset to update the Broadband Map with regards to the status of public libraries across the U.S. The Public Library Survey data set provides statistics on approximately 9,000 public libraries with approximately 17,000 individual public library outlets in the 50 states, the District of Columbia, and outlying territories.⁸

⁸ https://www.imls.gov/research-evaluation/data-collection/public-libraries-survey

LIE CA EA CA CA CA IO CA IO CA RC CA VA CA ALL CA FR CA FR CA FR CO DP CO ALL CO DP	IBRARY AST ANAHEM BRANCH BRARY OLUSA COUNTY FREE BRARY NNE BRANCH LIBRARY OCKLIN LIBRARY ALLEY SPRINGS BRANCH	OCEAN AVE. & LINCOLN BLVD. 8201 E. SANTA ANA CANYON RD. 738 MARKET ST. 25 EAST MAIN ST.	CARMEL ANAHEIM COLUSA		MONTEREY	NO LOCATION DATA	RESIDENTIAL	25/3 Mbps or greater	NO LOCATION DATA	NO LOCATION DATA	PARTICIPANT (FY22) YES	URBAN	CONSORTIUM	SERVICE PROVIDER Pacific Bell	TYPE FIBER	SPEED (MBPS) 100	SPEED (MBPS) 100
LIE CA EA CA CA CA IO CA IO CA RC CA VA CA ALL CA FR CA FR CA FR CO DP CO ALL CO DP	IBRARY AST ANAHEM BRANCH BRARY OLUSA COUNTY FREE BRARY NNE BRANCH LIBRARY OCKLIN LIBRARY ALLEY SPRINGS BRANCH	LINCOLN BLVD. 8201 E. SANTA ANA CANYON RD. 738 MARKET ST.	ANAHEIM														11997
LIE CA CC CA IO CA RC CA RC CA VA CA VA CA VA CA PI CA FR CA FR CO PI CO PI CO DP CO DP	IBRARY CULUSA COUNTY FREE IBRARY COUNTY FREE IBRARY COCKLIN LIBRARY COCKLIN LIBRARY ALLEY SPRINGS BRANCH	ANA CANYON RD. 738 MARKET ST.		92808										Telephone Company			
Lie CA IOI CA IOI CA IOI CA VA CA ALL CA PR CA PR CA PR CA PR CA PR CO PR CO DP CO DP	IBRARY ONE BRANCH LIBRARY OCKLIN LIBRARY ALLEY SPRINGS BRANCH		COLLISA		ORANGE	NOT BROADBAND SERVICEABLE	RESIDENTIAL	25/3 Mbps or greater	CAI	1369052277	YES	URBAN	LIBRARY SYSTEM	Pacific Bell Telephone	COPPER (DSL)	4.72	0.57
CA IOF CA RC CA VA CA VA CA VA CA VA CA VA CA VA CA PIP CO PIP CO PIP CO DP CO DP	OCKLIN LIBRARY	25 EAST MAIN ST.	002001	95932	COLUSA	NOT BROADBAND SERVICEABLE	RESIDENTIAL	25/3 Mbps or greater	CAI	1034000305	YES	RURAL	LIBRARY SYSTEM	Company FRONTIER COMMUNICATIO	FIBER	10	10
CA RC CA VA CA VA CA AL CA WE CA EA CA FR CO DP CO PINS CO DP CO DP CO DP	OCKLIN LIBRARY		IONE	95640	AMADOR	NOT BROADBAND	RESIDENTIAL	25/3 Mbps or greater	CAI	1286497709	YES	RURAL	LIBRARY	NS OF AMERICA	see notes	50	10
CA VA CA ALL CA WE CA EA CA FR CO DP CO DP DR CO DP DR CO DP	ALLEY SPRINGS BRANCH					SERVICEABLE							SYSTEM	Telephone Company			
CA AL CA WE CA EA CA FR CO DP CO PIL CO DP CO DP		4890 GRANITE DRIVE	ROCKLIN	95677	PLACER	NOT BROADBAND SERVICEABLE	RESIDENTIAL	25/3 Mbps or greater	CAI	1350925865	YES	URBAN	LIBRARY SYSTEM	Pacific Bell Telephone Company	FIBER	100	100
CA WE CA EA CA FR CO DP CO DP DIS CO ALL LIE CO DP	LAMEDA FREE LIBRARY	240 PINE ST.	VALLEY SPRINGS	95252	CALAVERAS	NOT BROADBAND SERVICEABLE	RESIDENTIAL	25/3 Mbps or greater	CAI	1029720017	YES	RURAL	CONSORTIUM	Pacific Bell Telephone	FIBER	1000	1000
CA EA CA FR CO DP CO DP CO DIS CO ALLIE CO DP		1550 OAK ST	ALAMEDA	94501	ALAMEDA	NOT BROADBAND	RESIDENTIAL	25/3 Mbps or greater	CAI	1322232493	YES	URBAN	CONSORTIUM	Company Pacific Bell	FIBER	1000	1000
CA EA CA FR CO DP CO DP CO DIS CO ALLIE CO DP						SERVICEABLE								Telephone Company			
CA FR CO DP CO PIM DIS CO CO ALL LIE CO	EST BRANCH LIBRARY	1125 UNIVERSITY AVE.	BERKELEY	94702	ALAMEDA	NOT BROADBAND SERVICEABLE	RESIDENTIAL	25/3 Mbps or greater	CAI	1322404138	YES	URBAN	CONSORTIUM	Pacific Bell Telephone Company	FIBER	10000	10000
CO DP CO PIM DIS CO ALL LIE CO DP		1800 EASTON DRIVE	BURLINGAME	94010	SAN MATEO	SERVED	RESIDENTIAL	25/3 Mbps or greater	RESIDENTIAL	1344609067	YES	URABN	CONSORTIUM	Pacific Bell Telephone	FIBER	see notes	see notes
CO PIN DIS CO ALL LIE CO DP	REMONT MAIN LIBRARY	2400 STEVENSON	FREMONT	94538	ALAMEDA	SERVED	RESIDENTIAL	25/3 Mbps or greater	GROUP QUARTERS	1322421264	YES	URBAN	Multiple	Company Pacific Bell	FIBER	see notes	see
CO PIN DIS CO ALL LIE CO DP		BLVD.					RESIDENTIAL							Telephone Company Comcast			notes
CO ALL CO DP	PL-WESTWOOD BRANCH	1000 SOUTH LOWELL BOULEVARD	DENVER	80219	DENVER	NO LOCATION DATA	RESIDENTIAL	25/3 Mbps or greater	NO LOCATION DATA	NO LOCATION DATA	YES	URBAN	CONSORTIUM	Business Communications	FIBER	5000	5000
CO DP	INE RIVER PUBLIC LIBRARY	395 BAYFIELD CENTER DRIVE	BAYFIELD	81122	LA PLATA	NOT BROADBAND SERVICEABLE	RESIDENTIAL	25/3 Mbps or greater	CAI	1290062241	YES	RURAL	LIBRARY	FastTrack Communications,	FIBER	200	200
CO DP		6739 SOUTH	CENTENNIAL	80112	ARAPAHOE	NOT BROADBAND	RESIDENTIAL	25/3 Mbps or greater	CAI	1349020269	YES	URBAN	LIBRARY	Inc. CenturyLink Level	FIBER	1000	1000
	IBRARY	UINTA STREET				SERVICEABLE							SYSTEM	3 Communications, LLC			
	PL-HADLEY BRANCH	1890 SOUTH GROVE STREET	DENVER	80219	DENVER	NOT BROADBAND SERVICEABLE	RESIDENTIAL	25/3 Mbps or greater	CAI	1347408620	YES	URBAN	CONSORTIUM	Comcast Business	FIBER	5000	5000
CO YO		8990 YORK	THORNTON	80229	ADAMS	NOT BROADBAND	RESIDENTIAL	25/3 Mbps or greater	CAI	1350388918	NO	N/A	N/A	Communications N/A	N/A	N/A	N/A
CO AU	URORA PUBLIC LIBRARY -	STREET 14949 EAST	AURORA	80012	ARAPAHOE	SERVICEABLE NOT BROADBAND		25/3 Mbps or greater	CAI	1348922666	NO	N/A	N/A	N/A	N/A	N/A	N/A
		ALAMEDA PARKWAY	DINOCALID	04040	MOTOT	SERVICEABLE	DEGIDENTIAL	05.018	011011/500	4054740007	10			51/A	11/4	1 1/4	
LIE	INOSAUR BRANCH IBRARY		DINOSAUR			SERVED		25/3 Mbps or greater	BUSINESS	1054713927	NO	N/A	N/A	N/A		N/A	N/A
	URLINGTON PL	7 SOUTH	BURLINGTON			SERVED SERVED		25/3 Mbps or greater 25/3 Mbps or greater	RESIDENTIAL	1066708089 1011168463	NO NO	N/A N/A		N/A N/A		N/A N/A	N/A N/A
CO DO	OUGLAS COUNTY	COMMERCIAL STREET 78885 LOUVIERS	LOUVIERS	an494	DOLIGIAS	SERVED	RESIDENTIAL	25/3 Minne or mention	RESIDENTIAL	1145943693	NO	N/A	N/A	N/A	N/A	N/A	N/A
LIE		78885 LOUVIERS BLVD	COUVIERS	oU131	DOUGLAS	OLAVED		25/3 Mbps or greater	- Calden IIML						~~~		305
		32 MAIN ST. SOUTH	BETHLEHEM	6751	LITCHFIELD	NO LOCATION DATA	RESIDENTIAL	25/3 Mbps or greater	NO LOCATION DATA	NO LOCATION DATA	NO	N/A	N/A	N/A	N/A	N/A	N/A
		355 ROUTE 6	ANDOVER			NOT BROADBAND SERVICEABLE		25/3 Mbps or greater	CAI	1133780231	YES	RURAL	LIBRARY	Dept of Admin Services, CT	FIBER	25	25
LIE	IBRARY	920 SAYBROOK RD.	HADDAM		MIDDLESEX	NOT BROADBAND SERVICEABLE		25/3 Mbps or greater	CAI	1103634808	YES	RURAL	LIBRARY	Dept of Admin Services, CT	FIBER	25	25
		1174 E. MAIN ST.	BRIDGEPORT		FAIRFIELD	NOT BROADBAND SERVICEABLE		25/3 Mbps or greater	CAI	1338341075	YES	URBAN	LIBRARY SYSTEM	Dept of Admin Services, CT	FIBER	25	25
LIE	IBRARY	227 MAIN ST.	EAST HAVEN		NEW HAVEN	NOT BROADBAND SERVICEABLE NOT BROADBAND		25/3 Mbps or greater	CAI	1335770535	YES	URBAN	LIBRARY	Dept of Admin Services, CT	FIBER	50	50
			HARTFORD			SERVICEABLE		25/3 Mbps or greater	CAI	1123643294	YES	URBAN	CONSORTIUM	Dept of Admin Services, CT	FIBER	10000	10000
LIE	IBRARY	150 MAIN ST. 1080 OLD POST	DEEP RIVER	6417	MIDDLESEX FAIRFIELD	NOT BROADBAND SERVICEABLE NOT BROADBAND		25/3 Mbps or greater 25/3 Mbps or greater	CAI	1103650257	NO	N/A N/A	N/A N/A	N/A N/A	N/A N/A	N/A	N/A N/A
	1	RD. 388 NORTH	GRANBY	6060		SERVICEABLE NOT BROADBAND		25/3 Mbps or greater	CAI	1123902792	NO	N/A	N/A	N/A	N/A	N/A	N/A
LIE	IBRARY	GRANBY ROAD 130 CHAPLIN ST.	CHAPLIN	6235	WINDHAM	SERVICEABLE		25/3 Mbps or greater	BUSINESS	1288949404	YES	RURAL	LIBRARY	Dept of Admin	FIBER	25	25
		1521 PINEAPPLE	MELBOURNE	32935		NOT BROADBAND		25/3 Mbps or greater	CAI	1336535671	YES	URBAN	LIBRARY	Services, CT Brevard Wireless,	FIBER	70	70
FL DR	IBRARY R. MARTIN LUTHER KING	AVENUE 955 EAST	MELBOURNE	32901	BREVARD	SERVICEABLE NOT BROADBAND		25/3 Mbps or greater	CAI	1336556823	YES	URBAN	SYSTEM	inc. Brevard Wireless,	FIBER	70	70
		UNIVERSITY BLVD. 1200 LANGLEY	PENSACOLA	32504	ESCAMBIA	SERVICEABLE NOT BROADBAND		25/3 Mbps or greater	CAI	1140179108	YES	URBAN	SYSTEM LIBRARY	inc. Uniti Fiber LLC	FIBER	100	100
FL M/	ARION COUNTY PUBLIC	AVENUE 2720 E SILVER	OCALA	34470	MARION	SERVICEABLE NOT BROADBAND	RESIDENTIAL	25/3 Mbps or greater	ENTERPRISE	1334780044	YES	URBAN	SYSTEM	Ocala	FIBER	220	220
00	ICALA	SPRINGS BLVD	NEPTUNE	00000	DUVAL	SERVICEABLE NOT BROADBAND	RESIDENTIAL	05.018	CAI	1324957173	1/50	URBAN	SYSTEM	Telecommuncatio n Dept BellSouth	FIBER	2000	2000
FL DE	EACHES BRANCH	600 THIRD STREET	BEACH	32200	DUVAL	SERVICEABLE	RESIDENTIAL	25/3 Mbps or greater	CAI	132495/1/3	YES	URBAN	SYSTEM	Telecommunicati ons, LLC	FIDER	2000	2000
FL SA	AN MARCO BRANCH	1513 LASALLE STREET	JACKSONVILLE	32207	DUVAL	NOT BROADBAND SERVICEABLE	RESIDENTIAL	25/3 Mbps or greater	CAI	1324789460	YES	URBAN	LIBRARY SYSTEM	BellSouth Telecommunicati	FIBER	2000	2000
FL LIE	IBERTY COUNTY	13016 NW CR 12	BRISTOL	32321	LIBERTY	NOT BROADBAND	RESIDENTIAL	25/3 Mbps or greater	CAI	1067364312	NO	N/A	N/A	ons, LLC N/A	N/A	N/A	N/A
ME	IBRARY/HARRELL IEMORIAL LIBRARY	1848 OHIO	LIVE OAK		SUWANNEE	SERVICEABLE	RESIDENTIAL		BUSINESS	1141020869							
PL SU RE	EGIONAL LIBRARY SYSTEM	AVENUE SOUTH/M.L. KING	LIVE OAK	32064	SUWANNEE	SERVED	RESIDENTIAL	25/3 Mbps or greater	BUSINESS	1141020869	YES	RURAL	LIBRARY SYSTEM	Windstream Communications, LLC	FIBER	200	200
FL HA	IALLANDALE BEACH	AV 351 OLD FEDERAL	HALLANDALE	33009	BROWARD	SERVED	RESIDENTIAL	25/3 Mbps or greater	BUSINESS	1360077704	YES	URBAN	LIBRARY	BellSouth	FIBER	1000	1000
BR	RANCH	HIGHWAY											SYSTEM	Telecommunicati ons, LLC			
	:	STAR ROAD	OCOEE			SERVED		25/3 Mbps or greater	BUSINESS	1320201349	YES	URBAN	LIBRARY SYSTEM	Smart City Solutions II, LLC		2000	2000
GA EP	PHESUS PUBLIC LIBRARY	200 ROGERS STREET	ROOPVILLE	30170	HEARD	NOT BROADBAND SERVICEABLE	RESIDENTIAL	25/3 Mbps or greater	CAI	1024972828	YES	RURAL	LIBRARY SYSTEM	DoveTel Communications, LLC	FIBER	100	100
GA IDE		605 TOM WATSON AVENUE	IDEAL	31041	MACON	NOT BROADBAND SERVICEABLE	RESIDENTIAL	25/3 Mbps or greater	CAI	1106840169	YES	RURAL	LIBRARY SYSTEM	Windstream Communications,	FIBER	200	200
GA WI		189 BELLVIEW	WINDER	30680	BARROW	NOT BROADBAND	RESIDENTIAL	25/3 Mbps or greater	CAI	1130247145	YES	URBAN	LIBRARY	LLC Windstream	FIBER	200	200
		STREET	CARTERON	00.17	PADTOW	SERVICEABLE	DEPIDENT	05/2 Miner	CAL	1109024045	VER	LIDDAN	SYSTEM	Communications, LLC	EIREP	1000	1000
	ARTERSVILLE PUBLIC	429 WEST MAIN STREET	CARTERSVILLE	30120	BARTOW	NOT BROADBAND SERVICEABLE	RESIDENTIAL	25/3 Mbps or greater	CAI	1108034645	YES	URBAN	LIBRARY SYSTEM	Comcast Business Communications	FIBER	1000	1000
GA FO		1501 STILES AVENUE	SAVANNAH	31401	CHATHAM	SERVED	RESIDENTIAL	25/3 Mbps or greater	RESIDENTIAL	1305063886	YES	URBAN	LIBRARY SYSTEM	Comcast Business	FIBER	100	100
GA TA	ALLAPOOSA PUBLIC	45 BOWDON	TALLAPOOSA	30176	HARALSON	SERVED	RESIDENTIAL	25/3 Mbps or greater	BUSINESS	1109712982	YES	RURAL	LIBRARY	Communications DoveTel	FIBER	200	200
LIE	IBRARY	STREET 858 ATHENS ROAD				050150		05 00 145 -					SYSTEM	Communications, LLC			
LIE	IBRARY	2740 FAST	LEXINGTON			SERVED		25/3 Mbps or greater 25/3 Mbps or greater	BUSINESS RESIDENTIAL	1038190326	YES	RURAL	SYSTEM	ENA Services, LLC Comcast	FIBER	200	200
LIE		CHEROKEE DRIVE		30115	a. ILI IOINLE			greater				Forma	SYSTEM	Business Communications			
GA PE	EMBROKE PUBLIC LIBRARY	1018 CAMELIA DRIVE	PEMBROKE	31321	BRYAN	SERVED	RESIDENTIAL	25/3 Mbps or greater	BUSINESS	1018613493	YES	RURAL	LIBRARY SYSTEM	Pembroke Telephone	FIBER	500	100
GA SO	OUTHWEST CHATHAM	14097 ABERCORN	SAVANNAH	31419	CHATHAM	SERVED	RESIDENTIAL	25/3 Mbps or greater	BUSINESS	1305045263	YES	URBAN	LIBRARY	Company, Inc. Comcast	FIBER	1000	1000
		STREET	WAIPAHU	96797	HONOLULU	NO LOCATION STAT			NO LOCATION DATA	NO LOCATION DATA	YES	URBAN	SYSTEM	Business Communications Hawaiian Telcom.	FIBER	1000	1000
		94-275 MOKUOLA STREET. 16-571 KEAALI-	KEAAU		HONOLULU	NO LOCATION DATA		25/3 Mbps or greater	NO LOCATION DATA	NO LOCATION DATA	YES	URBAN	LIBRARY SYSTEM LIBRARY	Hawaiian Telcom, Inc. Hawaiian Telcom,	FIBER	1000	1000
SC	CHOOL LIBRARY	16-571 KEAAU- PAHOA ROAD 96-3150 PIKAKE	PAHALA		HAWAII	NO LOCATION DATA		25/3 Mbps or greater 25/3 Mbps or greater	NO LOCATION DATA	NO LOCATION DATA	YES	URBAN	LIBRARY SYSTEM LIBRARY	Hawaiian Telcom, Inc. Hawaiian Telcom,	FIBER	1000	1000
SC	CHOOL LIBRARY	STREET 15 ALA MALAMA	KAUNAKAKAI	96748		NO LOCATION DATA		25/3 Mbps or greater	NO LOCATION DATA	NO LOCATION DATA	YES	URBAN	SYSTEM	Hawaiian Telcom, Inc. Hawaiian Telcom,	FIBER	1000	1000
	AIMEA PUBLIC LIBRARY	AVENUE 9750 KAUMUALII	WAIMEA		KAUAI	NO LOCATION DATA		25/3 Mbps or greater	NO LOCATION DATA	NO LOCATION DATA	YES	URBAN	SYSTEM	Hawaiian Telcom, Hawaiian Telcom,	FIBER	1000	1000
		HIGHWAY 90 SCHOOL ST.	KAHULUI			NOT BROADBAND		25/3 Mbps or greater	CAI	1292499859	YES	URBAN	SYSTEM LIBRARY	Inc. Hawaiian Telcom,	FIBER	1000	1000
	IEA PUBLIC LIBRARY	99-374 POHAI	AIEA	96701		SERVICEABLE SERVED		25/3 Mbps or greater	BUSINESS	1357522355	YES	URBAN	SYSTEM LIBRARY	Inc. Hawaiian Telcom,	FIBER	1000	1000
HI MO	ICCULLY-MOILIILI PUBLIC	PLACE 2211 S. KING ST.	HONOLULU	96826	HONOLULU	SERVED	RESIDENTIAL	25/3 Mbps or greater	BUSINESS	1357545357	YES	URBAN	SYSTEM LIBRARY SVETEM	Inc. Hawaiian Telcom,	FIBER	1000	1000
	IBRARY /AHIAWA PUBLIC LIBRARY	820 CALIFORNIA AVE.	WAHIAWA	96786	HONOLULU	SERVED	RESIDENTIAL	25/3 Mbps or greater	ENTERPRISE	1357598655	YES	URBAN	SYSTEM LIBRARY SYSTEM	Inc. Hawaiian Telcom, Inc.	FIBER	1000	1000
		AVE. 239 KUULEI RD.	KAILUA	96734	HONOLULU	SERVED	RESIDENTIAL	25/3 Mbps or greater	RESIDENTIAL	1357554857	YES	URBAN	LIBRARY SYSTEM	Inc. Hawaiian Telcom, Inc.	FIBER	1000	1000

STABR	LIBNAME	ADDRESS	CITY	ZIP	CNTY	FCC/BROADBAND STATUS	FCC/BROADBAND TYPE	FCC/SPEED	FCC/BUILDING TYPE	FCC/LOCATION ID	E-RATE	USAC	APPLICATION	INTERNET	CONNECTION	DOWNLOAD	UPLOAD
											PARTICIPANT (FY22)	LOCALE CATEGORY	TYPE	SERVICE PROVIDER	TYPE	SPEED (MBPS)	SPEED (MBPS)
	MASON MEMORIAL PUBLIC LIBRARY	104 WEST MAIN STREET	BUDA CAMP POINT	61314	BUREAU ADAMS	NO LOCATION DATA	RESIDENTIAL	25/3 Mbps or greater	NO LOCATION DATA	NO LOCATION DATA 1292362860	NO	N/A RURAL	N/A LIBRARY	N/A Adams	N/A FIBER	N/A 100	N/A 100
L.	LIBRARY DISTRICT	206 EAST STATE STREET 338 WEST	AUBURN		SANGAMON	NOT BROADBAND SERVICEABLE NOT BROADBAND	RESIDENTIAL	25/3 Mbps or greater 25/3 Mbps or greater	CAL	1292362860	YES	RURAL	LIBRARY	Adams TelSystems, Inc. Cable One, Inc.	FIBER	100	100
	DISTRICT	JEFFERSON STREET	ADDONIN	02010	Shirdhillon	SERVICEABLE	REGIDENTIAL	20/3 Mbps of greater		1304069691	TES	NURAL	LIDNAT	Gable One, Inc.	riben	150	100
L	BENTON PUBLIC LIBRARY DISTRICT	502 SOUTH MAIN STREET	BENTON	62812	FRANKLIN	NOT BROADBAND SERVICEABLE	RESIDENTIAL	25/3 Mbps or greater	CAI	1292285980	YES	RURAL	LIBRARY	Delta Communications	FIBER	200	40
L	BLUE ISLAND PUBLIC	2433 YORK	BLUE ISLAND	60406	соок	NOT BROADBAND	RESIDENTIAL	25/3 Mbps or greater	CAI	1327299769	YES	URBAN	LIBRARY	LLC Comcast	COPPER	200	20
	LIBRARY JOHN MOSSER PUBLIC	STREET 106 WEST MEEK	ABINGDON	81.410	KNOX	SERVICEABLE NOT BROADBAND	RESIDENTIAL	25/3 Mbps or greater	CAI	1144076149	NO	N/A	N/A	Business Communications	(CABLE)	N/A	N/A
	LIBRARY DISTRICT PANKHURST MEMORIAL	STREET 3 SOUTH	AMBOY	61310		SERVICEABLE NOT BROADBAND	RESIDENTIAL	25/3 Mbps or greater	CAL	1090417513	NO	N/A	N/A	N/A	N/A	N/A	N/A
	LIBRARY	JEFFERSON AVENUE				SERVICEABLE											
L	ARTHUR PUBLIC LIBRARY DISTRICT	225 SOUTH WALNUT STREET	ARTHUR	61911	MOULTRIE	NOT BROADBAND SERVICEABLE	RESIDENTIAL	25/3 Mbps or greater	CAI	1034788934	NO	N/A	N/A	N/A	N/A	N/A	N/A
L	BATAVIA PUBLIC LIBRARY DISTRICT	10 SOUTH BATAVIA AVENUE	BATAVIA	60510	KANE	NOT BROADBAND SERVICEABLE	RESIDENTIAL	25/3 Mbps or greater	CAI	1348675306	NO	N/A	N/A	N/A	N/A	N/A	N/A
L	CARY AREA PUBLIC LIBRARY DISTRICT	1606 THREE OAKS ROAD	CARY	60013	MCHENRY	SERVED	RESIDENTIAL	25/3 Mbps or greater	BUSINESS	1355160592	YES	URBAN	LIBRARY	Comcast Business Communications	FIBER	200	200
LA	JULIAN POYDRAS BRANCH	4985 JULIAN POYDRAS LANE	ROUGON	70773	POINTE COUPEE	NO LOCATION DATA	RESIDENTIAL	25/3 Mbps or greater	NO LOCATION DATA	NO LOCATION DATA	YES	RURAL	LIBRARY SYSTEM	Conterra Ultra Broadband, LLC	FIBER	3000	3000
LA	PIERRE PART BRANCH	2800 HWY 70 SOUTH	PIERRE PART	70339	ASSUMPTION	NOT BROADBAND SERVICEABLE	RESIDENTIAL	25/3 Mbps or greater	CAI	1129643524	YES	RURAL	LIBRARY SYSTEM	SkyRider Communications,	FIBER	20	20
LA	WEST BATON ROUGE	830 NORTH	PORT ALLEN	70767	WEST BATON	NOT BROADBAND	RESIDENTIAL	25/3 Mbps or greater	CAI	1067121979	YES	URBAN	LIBRARY	Inc. Cox Louisiana	FIBER	500	500
LA	PARISH LIBRARY CLAIBORNE PARISH	ALEXANDER AVENUE 909 EDGEWOOD	HOMER	71040	ROUGE	SERVICEABLE NOT BROADBAND	RESIDENTIAL	25/3 Mbps or greater	GAI	1072753111	YES	RURAL	SYSTEM	Telcom, LLC Hunt	FIBER	1000	1000
	LIBRARY	DRIVE	nowien	71040	CONBORNE	SERVICEABLE	REGIDENTIAL	20/3 Mbps of greater		1072733111	TES	NURAL	SYSTEM	Telecommunicati ons, LLC	riben	1000	1000
LA	SINGER SOUTH CENTRAL BRANCH	9130 HIGHWAY 27	SINGER	70660		SERVED	RESIDENTIAL	25/3 Mbps or greater	BUSINESS	1028494499	YES	RURAL	LIBRARY SYSTEM	Conterra Ultra Broadband, LLC	FIBER	100	100
LA	TENSAS PARISH LIBRARY	135 PLANK ROAD	ST. JOSEPH	71366	TENSAS	SERVED	RESIDENTIAL	25/3 Mbps or greater	RESIDENTIAL	1095999472	YES	RURAL	LIBRARY	Hunt Telecommunicati	FIBER	100	100
LA	MAMOU BRANCH	317A SECOND STREET	MAMOU	70554	EVANGELINE	SERVED	RESIDENTIAL	25/3 Mbps or greater	RESIDENTIAL	1014475859	YES	RURAL	LIBRARY SYSTEM	ons, LLC Detel Wireless	FIBER	100	100
LA	LOGANSPORT BRANCH LIBRARY	203 HWY 5	LOGANSPORT	71049	DESOTO	SERVED	RESIDENTIAL	25/3 Mbps or greater	RESIDENTIAL	1096063265	YES	RURAL	LIBRARY SYSTEM	Hunt	FIBER	200	200
LA	RICHLAND PARISH LIBRARY	1410 LOUISA	RAYVILLE	71269	RICHLAND	SERVED	RESIDENTIAL	25/3 Mbps or greater	RESIDENTIAL	1287265020	YES	RURAL	LIBRARY	ons, LLC Hunt	FIBER	1000	1000
		STREET											SYSTEM	Telecommunicati ons, LLC			
LA	MARINGOUIN BRANCH	77175 RIDGEWOOD DRIVE	MARINGOUIN	70757	IBERVILLE	SERVED	RESIDENTIAL	25/3 Mbps or greater	RESIDENTIAL	1287240671	YES	RURAL	LIBRARY SYSTEM	Conterra Ultra Broadband, LLC	FIBER	2000	2000
ма	BUCKLAND PUBLIC LIBRARY	30 UPPER ST.	BUCKLAND	1338	FRANKLIN	NOT BROADBAND SERVICEABLE	RESIDENTIAL	25/3 Mbps or greater	CAI	1297288763	YES	RURAL	CONSORTIUM	Crocker Communications,	FIBER	10	10
MA	GLEASON PUBLIC LIBRARY	22 BEDFORD	CARLISLE	1741	MIDDLESEX	NOT BROADBAND	RESIDENTIAL	25/3 Mbps or greater	CAI	1319151033	YES	RURAL	CONSORTIUM	Inc. Comcast Cable	COPPER	200	200
		ROAD				SERVICEABLE								Communications, LLC	(CABLE)		
MA	MATTAPAN BRANCH LIBRARY	1350 BLUE HILL AVE.	MATTAPAN	2126	SUFFOLK	NOT BROADBAND SERVICEABLE	RESIDENTIAL	25/3 Mbps or greater	CAI	1307053302	YES	URBAN	CONSORTIUM	City of Boston - Dept of Innovation &	FIBER	1000	
ма	SOUTH BOSTON BRANCH	646 EAST	SOUTH BOSTON	2127	SUFFOLK	NOT BROADBAND	RESIDENTIAL	25/3 Mbps or greater	CAI	1307005480	YES	URBAN	CONSORTIUM	Technology City of Boston -	FIBER	1000	1000
	LIBRARY	BROADWAY				SERVICEABLE								Dept of Innovation &			
ма	AVON PUBLIC LIBRARY	280 WEST MAIN	AVON	2322	NORFOLK	NOT BROADBAND SERVICEABLE	RESIDENTIAL	25/3 Mbps or greater	CAI	1343641861	NO	N/A	N/A	Technology N/A	N/A	N/A	N/A
ма	BERLIN PUBLIC LIBRARY	23 CARTER STREET	BERLIN	1503	WORCESTER	NOT BROADBAND SERVICEABLE	RESIDENTIAL	25/3 Mbps or greater	CAI	1331658260	NO	N/A	N/A	N/A	N/A	N/A	N/A
ма	BREWSTER LADIES' LIBRARY	1822 MAIN STREET	BREWSTER	2631	BARNSTABLE	NOT BROADBAND SERVICEABLE + SERVED	RESIDENTIAL	25/3 Mbps or greater	CAI + BUSINESS	1350802609	YES	URBAN	CONSORTIUM	OpenCape Corporation	FIBER	1244	1244
ма	MEMORIAL HALL LIBRARY	2 NORTH MAIN STREET	ANDOVER	1810	ESSEX	NOT BROADBAND SERVICEABLE + SERVED	RESIDENTIAL	25/3 Mbps or greater	CAI + BUSINESS	1340451071	NO	N/A	N/A	N/A	N/A	N/A	N/A
MA	NORTH END BRANCH LIBRARY	25 PARMENTER STREET	BOSTON	2113	SUFFOLK	SERVED	RESIDENTIAL	25/3 Mbps or greater	RESIDENTIAL	1307012112	YES	URBAN	CONSORTIUM	City of Boston - Dept of	FIBER	1000	1000
														Innovation & Technology			
MA		600 GLINIEWICZ WAY 7238	ABINGTON		PLYMOUTH	SERVED	RESIDENTIAL	25/3 Mbps or greater	BUSINESS	1344384300	NO	N/A BURAL	N/A LIBRARY	N/A	N/A	N/A	N/A 100
M	DARCY LIBRARY OF BEULAH	COMMERCIAL STREET	BEULAH	49617	BENZIE	NO LOCATION DATA	RESIDENTIAL	25/3 Mbps or greater	NO LOCATION DATA	NO LOCATION DATA	YES	HUHAL	LIBHAHY	Merit Network, Inc.	FIBER	100	100
м	BACON MEMORIAL DISTRICT LIBRARY	45 VINEWOOD STREET	WYANDOTTE	48192	WAYNE	NOT BROADBAND SERVICEABLE	RESIDENTIAL	25/3 Mbps or greater	CAI	1368142771	YES	URBAN	CONSORTIUM	Merit Network, Inc.	FIBER	100	100
мі	BELLAIRE PUBLIC LIBRARY	111 SOUTH BRIDGE STREET	BELLAIRE	49615	ANTRIM	NOT BROADBAND SERVICEABLE	RESIDENTIAL	25/3 Mbps or greater	CAI	1104376633	YES	RURAL	LIBRARY	Charter Communications	COPPER (CABLE)	200	10
мі	ALVAH N. BELDING MEMORIAL LIBRARY	302 EAST MAIN STREET	BELDING	48809	IONIA	NOT BROADBAND SERVICEABLE	RESIDENTIAL	25/3 Mbps or greater	CAI	1297617709	YES	RURAL	LIBRARY	Operating, LLC Charter Communications	COPPER	600	20
MI	BURR OAK TOWNSHIP	220 SOUTH	BURR OAK	10000	ST. JOSEPH	NOT BROADBAND	RESIDENTIAL	25/3 Mbps or greater	CAI	1068776639	NO	N/A	N/A	Operating, LLC N/A	(CABLE)	N/A	N/A
MI	LIBRARY CHARLES A. RANSOM	SECOND STREET	PLAINWELL		ALLEGAN	SERVICEABLE NOT BROADBAND	RESIDENTIAL	25/3 Mbps or greater	CAL	1315150904	NO	N/A	N/A	N/A	N/A	N/A	N/A
	DISTRICT LIBRARY	SHERWOOD AVENUE				SERVICEABLE	-										
м	COLUMBIA TOWNSHIP LIBRARY	6456 CENTER STREET	UNIONVILLE	48767	TUSCOLA	NOT BROADBAND SERVICEABLE	RESIDENTIAL	25/3 Mbps or greater	CAI	1030011344	YES	RURAL	CONSORTIUM	N/A	DARK FIBER	N/A	N/A
MI	CARSON CITY PUBLIC LIBRARY	102 WEST MAIN STREET	CARSON CITY	48811	MONTCALM	SERVED	RESIDENTIAL	25/3 Mbps or greater	BUSINESS	1104612933	YES	RURAL	LIBRARY SYSTEM	Point Broadband Fiber Holding, LLC	FIBER	200	200
м	SUPERIOR DISTRICT	541 LIBRARY DRIVE	SAULT STE. MARIE	49783	CHIPPEWA	SERVED	RESIDENTIAL	25/3 Mbps or greater	RESIDENTIAL	1293528380	YES	RURAL	CONSORTIUM	Merit Network, Inc.	FIBER	500	500
м	UNION TOWNSHIP LIBRARY BRANCH	195 NORTH BROADWAY	UNION CITY	49094	BRANCH	SERVED	RESIDENTIAL	25/3 Mbps or greater	RESIDENTIAL	1287368321	NO	N/A	N/A	N/A	N/A	N/A	N/A
MN		240 W. FOURTH ST.	RUSH CITY	55069	CHISAGO	NO LOCATION DATA	RESIDENTIAL	25/3 Mbps or greater	NO LOCATION DATA	NO LOCATION DATA	YES	RURAL	CONSORTIUM	Office of	FIBER	100	100
L					Monphage		DEDIDENTIAL	05.00 Million and 1	1010000	101001	1/20	DUDA:	00100	Enterprise Technology	51050	100	100
MN	UPSALA PUBLIC LIBRARY	117 N MAIN STREET	UPSALA	56384	MORRISON	NO LOCATION DATA	RESIDENTIAL	25/3 Mbps or greater	NO LOCATION DATA	NO LOCATION DATA	YES	RURAL	CONSORTIUM	State of MN- Office of Enterprise	FIBER	100	100
MN	AITKIN PUBLIC LIBRARY	110 1ST AVENUE	AITKIN	56431	AITKIN	NOT BROADBAND	RESIDENTIAL	25/3 Mbps or greater	CAI	1137442343	YES	RURAL	CONSORTIUM	Technology State of MN-	FIBER	100	100
		NE				SERVICEABLE								Office of Enterprise			
MN	BUFFALO PUBLIC LIBRARY	18 NW LAKE BLVD	BUFFALO	55313	WRIGHT	NOT BROADBAND SERVICEABLE	RESIDENTIAL	25/3 Mbps or greater	CAI	1137442343	YES	RURAL	CONSORTIUM	Technology State of MN- Office of	FIBER	100	100
						SERVICEABLE								Enterprise Technology			
MN	LONG PRAIRIE PUBLIC LIBRARY	42 3RD STREET NORTH	LONG PRAIRIE	56347	TODD	NOT BROADBAND SERVICEABLE	RESIDENTIAL	25/3 Mbps or greater	CAI	1100321225	YES	RURAL	CONSORTIUM	State of MN- Office of	FIBER	100	100
														Enterprise Technology			
MN	AURORA PUBLIC LIBRARY	AVENUE NO	AURORA		ST. LOUIS	NOT BROADBAND SERVICEABLE NOT BROADBAND	RESIDENTIAL	25/3 Mbps or greater	GAI	1345965619	YES	RURAL	CONSORTIUM	Northeast Service Cooperative Northeast Service	FIBER	1000	1000
MN	COOK PUBLIC LIBRARY HOYT LAKES PUBLIC	103 SOUTH RIVER ST. 206 KENNEDY	COOK HOYT LAKES		ST. LOUIS	NOT BROADBAND SERVICEABLE NOT BROADBAND	RESIDENTIAL	25/3 Mbps or greater 25/3 Mbps or greater	CAI	1345967031	YES	RURAL	CONSORTIUM	Northeast Service Cooperative Northeast Service	FIBER	1000	1000
MN	LIBRARY CIRCLE PINES: CENTENNIAL	MEMORIAL DR 100 CIVIC	CIRCLE PINES		ANOKA	SERVICEABLE NOT BROADBAND	RESIDENTIAL	25/3 Mbps or greater	CAL	1302412868	YES	URBAN	LIBRARY	Anoka County	FIBER	1000	1000
MN	BRANCH LIBRARY BRECKENRIDGE LIBRARY	HEIGHTS CIRCLE 205 7TH ST N	BRECKENRIDGE		WILKIN	SERVICEABLE	RESIDENTIAL	25/3 Mbps or greater	RESIDENTIAL +	1114013545	YES	RURAL	SYSTEM	Broadband VAL-ED Joint	FIBER	1000	1000
1									BUSINESS					Venture LLP, dba 702			
					CRAVEN	NOT BROADBAND SERVICEABLE	RESIDENTIAL	25/3 Mbps or greater	CAI	1294845185	YES	RURAL	LIBRARY SYSTEM	Communications DSCI LLC	FIBER	1	1
NC	VANCEBORO-CRAVEN	7931 MAIN ST	VANCEBORO	28586			1		CAI	1140864339	YES	RURAL		+		50	50
NC NC	COUNTY PUBLIC LIBRARY SALLIE H. JENKINS	7931 MAIN ST 302 BROAD ST	VANCEBORO AULANDER	28586	BERTIE	NOT BROADBAND	RESIDENTIAL	25/3 Mbps or greater	Cond.		163	HUHAL	LIBRARY SYSTEM	MCNC	FIBER		
	COUNTY PUBLIC LIBRARY SALLIE H. JENKINS MEMORIAL LIBRARY						RESIDENTIAL	25/3 Mbps or greater 25/3 Mbps or greater	CAI	1083848012	YES	RURAL	LIBHAHY SYSTEM LIBRARY SYSTEM	MCNC	FIBER	50	50
NC	COUNTY PUBLIC LIBRARY SALLIE H. JENKINS MEMORIAL LIBRARY	302 BROAD ST	AULANDER	27805	BERTIE	NOT BROADBAND SERVICEABLE NOT BROADBAND							SYSTEM			50	50 100
NC NC NC NC	COUNTY PUBLIC LIBRARY SALLIE H. JENKINS MEMORIAL LIBRARY MARTIN MEMORIAL LIBRARY PASQUOTANK COUNTY LIBRARY ANDREWS PUBLIC LIBRARY	302 BROAD ST 200 N SMITHWICK ST 100 E COLONIAL AVE 871 MAIN ST	AULANDER WILLIAMSTON ELIZABETH CITY ANDREWS	27805	BERTIE MARTIN PASQUOTANK CHEROKEE	NOT BROADBAND SERVICEABLE NOT BROADBAND SERVICEABLE NOT BROADBAND SERVICEABLE NOT BROADBAND SERVICEABLE	RESIDENTIAL RESIDENTIAL RESIDENTIAL	25/3 Mbps or greater		1083848012 1287929381 1063937050	YES YES YES	RURAL RURAL RURAL	SYSTEM LIBRARY SYSTEM LIBRARY SYSTEM LIBRARY SYSTEM	MCNC	FIBER FIBER FIBER	50 100 100	
	COUNTY PUBLIC LIBRARY SALLIE H. JENKINS MEMORIAL LIBRARY MARTIN MEMORIAL LIBRARY PASQUOTANK COUNTY LIBRARY	302 BROAD ST 200 N SMITHWICK ST 100 E COLONIAL AVE	AULANDER WILLIAMSTON ELIZABETH CITY ANDREWS	27805 27892 27905	BERTIE MARTIN PASQUOTANK CHEROKEE	NOT BROADBAND SERVICEABLE NOT BROADBAND SERVICEABLE NOT BROADBAND SERVICEABLE NOT BROADBAND	RESIDENTIAL	25/3 Mbps or greater 25/3 Mbps or greater	CAI	1083848012 1287929381	YES	RURAL	SYSTEM LIBRARY SYSTEM LIBRARY SYSTEM LIBRARY	MCNC MCNC BalsamWest FiberNET, LLC Charter Communications	FIBER		100
NC NC NC NC	COUNTY PUBLIC LIBRARY SALIE H. JENINS MENORIAL LIBRARY MARTIN MEMORIAL LIBRARY PASQUOTANK COUNTY LIBRARY ANDREWS PUBLIC LIBRARY MOUNT AIRY PUBLIC LIBRARY	302 BROAD ST 200 N SMITHWICK ST 100 E COLONIAL AVE 871 MAIN ST	AULANDER WILLIAMSTON ELIZABETH CITY ANDREWS	27805 27892 27905 28901 27030	BERTIE MARTIN PASQUOTANK CHEROKEE	NOT BROADBAND SERVICEABLE NOT BROADBAND SERVICEABLE NOT BROADBAND SERVICEABLE NOT BROADBAND SERVICEABLE NOT BROADBAND	RESIDENTIAL RESIDENTIAL RESIDENTIAL	25/3 Mbps or greater 25/3 Mbps or greater 25/3 Mbps or greater		1083848012 1287929381 1063937050	YES YES YES	RURAL RURAL RURAL	SYSTEM LIBRARY SYSTEM LIBRARY SYSTEM LIBRARY LIBRARY	MCNC MCNC BalsamWest FiberNET, LLC Charter	FIBER FIBER FIBER	100	100 100

Name Name <th< th=""><th>STABR</th><th>LIBNAME</th><th>ADDRESS</th><th>CITY</th><th>ZIP</th><th>CNTY</th><th>FCC/BROADBAND STATUS</th><th>FCC/BROADBAND TYPE</th><th>FCC/SPEED</th><th>FCC/BUILDING TYPE</th><th>FCC/LOCATION ID</th><th>E-RATE PARTICIPANT</th><th>USAC</th><th>APPLICATION TYPE</th><th>INTERNET</th><th>CONNECTION TYPE</th><th>DOWNLOAD SPEED</th><th>UPLOAD</th></th<>	STABR	LIBNAME	ADDRESS	CITY	ZIP	CNTY	FCC/BROADBAND STATUS	FCC/BROADBAND TYPE	FCC/SPEED	FCC/BUILDING TYPE	FCC/LOCATION ID	E-RATE PARTICIPANT	USAC	APPLICATION TYPE	INTERNET	CONNECTION TYPE	DOWNLOAD SPEED	UPLOAD
NormNor	NC	PINEBLUFF PUBLIC LIBRARY	305 E BALTIMORE	PINEBLUFF	28373	MOORE	NOT BROADBAND	RESIDENTIAL	25/3 Mbps or greater	CAL	1092492649	(FY22)	CATEGORY		PROVIDER		(MBPS)	(MBPS)
D Description Description <thdescription< th=""> <thdesc< td=""><td></td><td></td><td></td><td></td><td></td><td></td><td></td><td></td><td></td><td></td><td></td><td></td><td></td><td>SYSTEM</td><td>Information Technology</td><td>(CABLE)</td><td></td><td></td></thdesc<></thdescription<>														SYSTEM	Information Technology	(CABLE)		
NNormal	NC	TRAPHILL BRANCH LIBRARY	6938 TRAPHILL RD	TRAPHILL	28685	WILKES	SERVED	RESIDENTIAL	25/3 Mbps or greater	BUSINESS	1080548664	YES	RURAL		SkyBest	FIBER	20	20
b b			445 005501 1001	DOLL OOKOUTU LE	00570	101150	050150	DEGIDENTIAL	05 00 1411	DEDIDENTIAL	4004000005	1/50	011041		Inc.	51050	500	500
	NC	LIBRARY	ST	POLLOCKSVILLE	285/3	JUNES	SERVED	RESIDENTIAL	25/3 Mbps or greater	RESIDENTIAL	1064623095	TES	HUHAL		Carolina	FIBER	500	500
DDD <thd< th="">DDDD<th< td=""><td></td><td></td><td></td><td></td><td></td><td></td><td></td><td></td><td></td><td></td><td></td><td></td><td></td><td></td><td>FKA Embarq</td><td></td><td></td><td></td></th<></thd<>															FKA Embarq			
100 <td></td> <td>LIBRARY</td> <td>STREET</td> <td></td> <td></td> <td></td> <td>SERVICEABLE</td> <td></td> <td></td> <td></td> <td></td> <td></td> <td></td> <td>SYSTEM</td> <td>Jersey Inc</td> <td></td> <td></td> <td>100</td>		LIBRARY	STREET				SERVICEABLE							SYSTEM	Jersey Inc			100
NN <t< td=""><td>NJ</td><td>DELANCO PUBLIC LIBARY</td><td>1303 BURLINGTON AVENUE</td><td>BURLINGTON</td><td>8075</td><td>BURLINGTON</td><td>NOT BROADBAND SERVICEABLE</td><td>RESIDENTIAL</td><td>25/3 Mbps or greater</td><td>CAI</td><td>1344010713</td><td>YES</td><td>URBAN</td><td></td><td>Business</td><td></td><td>150</td><td>20</td></t<>	NJ	DELANCO PUBLIC LIBARY	1303 BURLINGTON AVENUE	BURLINGTON	8075	BURLINGTON	NOT BROADBAND SERVICEABLE	RESIDENTIAL	25/3 Mbps or greater	CAI	1344010713	YES	URBAN		Business		150	20
	NJ	ATLANTIC COUNTY LIBRARY	40 FARRAGUT	MAYS LANDING	8330	ATLANTIC		RESIDENTIAL	25/3 Mbps or greater	CAI	1352015006	YES	URBAN		Verizon New	FIBER	1000	1000
N Norm	NJ	ABSECON PUBLIC LIBRARY	305 NEW JERSEY	ABSECON	8201	ATLANTIC	NOT BROADBAND	RESIDENTIAL	25/3 Mbps or greater	CAI	1351954316	YES	URBAN	LIBRARY	Verizon New	FIBER	1000	1000
N Norm	NJ		505 PALISADE	CLIFFSIDE PARK	7010	BERGEN	NOT BROADBAND	RESIDENTIAL	25/3 Mbps or greater	CAI	1081857081	NO	N/A			N/A	N/A	N/A
NNN <td>NJ</td> <td>MAURICE M. PINE FREE</td> <td>10-01 FAIR LAWN</td> <td>FAIR LAWN</td> <td>7410</td> <td>BERGEN</td> <td>NOT BROADBAND</td> <td>RESIDENTIAL</td> <td>25/3 Mbps or greater</td> <td>CAI</td> <td>1081725781</td> <td>NO</td> <td>N/A</td> <td>N/A</td> <td>N/A</td> <td>N/A</td> <td>N/A</td> <td>N/A</td>	NJ	MAURICE M. PINE FREE	10-01 FAIR LAWN	FAIR LAWN	7410	BERGEN	NOT BROADBAND	RESIDENTIAL	25/3 Mbps or greater	CAI	1081725781	NO	N/A	N/A	N/A	N/A	N/A	N/A
NNormNN <t< td=""><td>NJ</td><td>HILLSDALE FREE PUBLIC</td><td>509 HILLSDALE</td><td>HILLSDALE</td><td>7642</td><td>BERGEN</td><td>NOT BROADBAND</td><td>RESIDENTIAL</td><td>25/3 Mbps or greater</td><td>CAI</td><td>1081921826</td><td>NO</td><td>N/A</td><td>N/A</td><td>N/A</td><td>N/A</td><td>N/A</td><td>N/A</td></t<>	NJ	HILLSDALE FREE PUBLIC	509 HILLSDALE	HILLSDALE	7642	BERGEN	NOT BROADBAND	RESIDENTIAL	25/3 Mbps or greater	CAI	1081921826	NO	N/A	N/A	N/A	N/A	N/A	N/A
NNormalNorma	NJ	NEW MILFORD PUBLIC	200 DAHLIA	NEW MILFORD	7646	BERGEN	NOT BROADBAND	RESIDENTIAL	25/3 Mbps or greater	CAI	1081744840	NO	N/A	N/A	N/A	N/A	N/A	N/A
M M </td <td>NJ</td> <td></td> <td>840 TEANECK</td> <td>TEANECK</td> <td>7666</td> <td>BERGEN</td> <td>NOT BROADBAND SERVICEABLE</td> <td>RESIDENTIAL</td> <td>25/3 Mbps or greater</td> <td>ENTERPRISE</td> <td>1081755370</td> <td>NO</td> <td>N/A</td> <td>N/A</td> <td>N/A</td> <td>N/A</td> <td>N/A</td> <td>N/A</td>	NJ		840 TEANECK	TEANECK	7666	BERGEN	NOT BROADBAND SERVICEABLE	RESIDENTIAL	25/3 Mbps or greater	ENTERPRISE	1081755370	NO	N/A	N/A	N/A	N/A	N/A	N/A
Image Image Image <																	N/A	N/A
Image															Inc.		40	40
D D D </td <td></td> <td>LIBRARY</td> <td>NE</td> <td></td> <td></td> <td></td> <td>SERVICEABLE</td> <td></td> <td></td> <td></td> <td></td> <td></td> <td></td> <td>SYSTEM</td> <td>Networks, LLC</td> <td></td> <td></td> <td>100</td>		LIBRARY	NE				SERVICEABLE							SYSTEM	Networks, LLC			100
Partial Partial <t< td=""><td></td><td>LIBRARY</td><td>AVENUE</td><td></td><td></td><td></td><td>SERVICEABLE</td><td></td><td></td><td></td><td></td><td></td><td></td><td></td><td></td><td></td><td></td><td>N/A</td></t<>		LIBRARY	AVENUE				SERVICEABLE											N/A
Description De			NE				SERVICEABLE											N/A
MMM <td>NM</td> <td>BROADWAY/FRANCES</td> <td>1025 BROADWAY SE</td> <td>ALBUQUERQUE</td> <td>87102</td> <td>BEHNALILLO</td> <td>SERVICEABLE</td> <td>RESIDENTIAL</td> <td>20/3 Mbps or greater</td> <td>CAI</td> <td>1285721957</td> <td>NU</td> <td>N/A</td> <td>n/A</td> <td>nl/A</td> <td>n/A</td> <td>N/A</td> <td>N/A</td>	NM	BROADWAY/FRANCES	1025 BROADWAY SE	ALBUQUERQUE	87102	BEHNALILLO	SERVICEABLE	RESIDENTIAL	20/3 Mbps or greater	CAI	1285721957	NU	N/A	n/A	nl/A	n/A	N/A	N/A
MMM <td>NM</td> <td></td> <td>101 S. HALAGUENO</td> <td>CARLSBAD</td> <td>88220</td> <td>EDDY</td> <td></td> <td>RESIDENTIAL</td> <td>25/3 Mbps or greater</td> <td>CAI</td> <td>1284659765</td> <td>NO</td> <td>N/A</td> <td>N/A</td> <td>N/A</td> <td>N/A</td> <td>N/A</td> <td>N/A</td>	NM		101 S. HALAGUENO	CARLSBAD	88220	EDDY		RESIDENTIAL	25/3 Mbps or greater	CAI	1284659765	NO	N/A	N/A	N/A	N/A	N/A	N/A
Merr Mer Mer <td>NM</td> <td>WOOLWORTH COMMUNITY LIBRARY ANNEX</td> <td></td> <td>JAL</td> <td>88252</td> <td>LEA</td> <td>NOT BROADBAND</td> <td>RESIDENTIAL</td> <td>25/3 Mbps or greater</td> <td>CAI + BUSINESS</td> <td>1103854269</td> <td>NO</td> <td>N/A</td> <td>N/A</td> <td>N/A</td> <td>N/A</td> <td>N/A</td> <td>N/A</td>	NM	WOOLWORTH COMMUNITY LIBRARY ANNEX		JAL	88252	LEA	NOT BROADBAND	RESIDENTIAL	25/3 Mbps or greater	CAI + BUSINESS	1103854269	NO	N/A	N/A	N/A	N/A	N/A	N/A
Image	NM			LAS VEGAS	87701	SAN MIGUEL		RESIDENTIAL	25/3 Mbps or greater	RESIDENTIAL	1083883680	YES	RURAL	LIBRARY		FIBER	500	500
Note	NM	ESPANOLA PUBLIC I IRRAPY	313 NORTH PASEO	ESPANOLA	87539	RIO ARRIBA	SERVED	RESIDENTIAL	25/3 Mbps or greater	RESIDENTIAL	1284879135	NO	N/A	N/A	ons, Inc	N/A	N/A	N/A
Norme Norme <t< td=""><td></td><td></td><td>DE ONATE</td><td></td><td></td><td></td><td></td><td></td><td></td><td></td><td></td><td></td><td></td><td></td><td></td><td></td><td></td><td>N/A</td></t<>			DE ONATE															N/A
Decision Dec		LIBRARY AMARGOSA VALLEY	AVENUE 1660 EAST			-												100
Image Marce Marce <t< td=""><td></td><td>LIBRARY DISTRICT</td><td>AMARGOSA FARM ROAD</td><td></td><td></td><td></td><td></td><td></td><td></td><td></td><td></td><td></td><td></td><td></td><td></td><td>(MICROWAVE)</td><td></td><td></td></t<>		LIBRARY DISTRICT	AMARGOSA FARM ROAD													(MICROWAVE)		
D Decision of the control	NV	CARLIN BRANCH LIBRARY	330 MEMORY LANE	CARLIN	89822	ELKO	SERVICEABLE	BUSINESS	25/3 Mbps or greater	CAI	1297898557	YES	RURAL	LIBRARY SYSTEM	Satview Broadband LTD	FIBER	100	100
Image: bit short and short an	NV	BLUE DIAMOND LIBRARY		BLUE DIAMOND	89004	CLARK	SERVICEABLE	BUSINESS	25/3 Mbps or greater	GAI	1371556027	YES	RURAL			FIBER	1000	1000
Image with the sectorImage with the sect	NV	INDIAN SPRINGS LIBRARY	715 GRETTA LANE	INDIAN SPRINGS	89018	CLARK	NOT BROADBAND SERVICEABLE	BUSINESS	25/3 Mbps or greater	GAI	1371573554	YES	RURAL			FIBER	1000	1000
I 	NV		75 SKI CHALET PL	LAS VEGAS	89124	CLARK		BUSINESS	25/3 Mbps or greater	CAI	1371560043	YES	URBAN			FIBER	1000	1000
III <th< td=""><td>NV</td><td>SUNRISE LIBRARY</td><td></td><td>LAS VEGAS</td><td>89110</td><td>CLARK</td><td></td><td>BUSINESS</td><td>25/3 Mbps or greater</td><td>CAI</td><td>1370878682</td><td>YES</td><td>URBAN</td><td></td><td>Cox Nevada Telcom, LLC</td><td>FIBER</td><td>1000</td><td>1000</td></th<>	NV	SUNRISE LIBRARY		LAS VEGAS	89110	CLARK		BUSINESS	25/3 Mbps or greater	CAI	1370878682	YES	URBAN		Cox Nevada Telcom, LLC	FIBER	1000	1000
Image <th< td=""><td>NV</td><td>WHITNEY LIBRARY</td><td></td><td>LAS VEGAS</td><td>89122</td><td>CLARK</td><td></td><td>BUSINESS</td><td>25/3 Mbps or greater</td><td>GAI</td><td>1370879552</td><td>YES</td><td>URBAN</td><td></td><td></td><td>FIBER</td><td>1000</td><td>1000</td></th<>	NV	WHITNEY LIBRARY		LAS VEGAS	89122	CLARK		BUSINESS	25/3 Mbps or greater	GAI	1370879552	YES	URBAN			FIBER	1000	1000
N N N N 	NV	DOUGLAS COUNTY PUBLIC LIBRARY		MINDEN	89423	DOUGLAS		BUSINESS	25/3 Mbps or greater	GAI	1120241232	NO	N/A	N/A	N/A	N/A	N/A	N/A
III <th< td=""><td>NV</td><td>EUREKA BRANCH LIBRARY</td><td>80 S MONROE</td><td>EUREKA</td><td>89316</td><td>EUREKA</td><td>SERVED</td><td>BUSINESS</td><td>25/3 Mbps or greater</td><td>BUSINESS</td><td>1080051689</td><td>YES</td><td>RURAL</td><td></td><td></td><td></td><td>200</td><td>200</td></th<>	NV	EUREKA BRANCH LIBRARY	80 S MONROE	EUREKA	89316	EUREKA	SERVED	BUSINESS	25/3 Mbps or greater	BUSINESS	1080051689	YES	RURAL				200	200
Next Next </td <td></td> <td></td> <td>PKWY</td> <td></td> <td></td> <td>-</td> <td></td> <td></td> <td></td> <td>ENTERPRISE</td> <td></td> <td>-</td> <td></td> <td>SYSTEM</td> <td></td> <td></td> <td></td> <td>3000</td>			PKWY			-				ENTERPRISE		-		SYSTEM				3000
No Description of the sector of the sec	PA		4724 BAUM BLVD	PITTSBURGH	15213	ALLEGHENY	NO LOCATION DATA	RESIDENTIAL	25/3 Mbps or greater	NO LOCATION DATA	NO LOCATION DATA	YES	URBAN	CONSORTIUM	Business	FIBER	6000	6000
Phy Right Solution Robin Line Solution Robin Li	PA	BROWNSVILLE FREE PUBLIC	100 SENECA ST	BROWNSVILLE	15417	FAYETTE	NOT BROADBAND	RESIDENTIAL	25/3 Mbps or greater	CAI	1049852770	YES	URBAN	LIBRARY	Cogeco US	FIBER	100	100
No Normal Action	PA	STEY NEVANT PUBLIC	1000 ROEMER	FARRELL	16121	MERCER	NOT BROADBAND	RESIDENTIAL	25/3 Mbps or greater	GAI	1295102846	YES	URBAN	LIBRARY	Charter	COPPER	100	100
Image Image <															Operating, LLC			
Matrix Distance Distance <thdistance< th=""> Distance <</thdistance<>	РА	DONOHA PUBLIC LIBHARY	510 MELDON AVE	DONOHA	15033	WASHINGTON	SERVICEABLE	HESIDENTIAL	25/3 Mbps or greater	CAI	1302520943	YES	URBAN	LIBHAHY	Business	FIBER	300	300
Image: space s	PA		10 W MANILLA AVE	PITTSBURGH	15220	ALLEGHENY		RESIDENTIAL	25/3 Mbps or greater	CAI	1365438646	YES	URBAN	CONSORTIUM	Comcast	FIBER	6000	6000
Normet	PA		403 FOX CHAPEL	PITTSBURGH	15238	ALLEGHENY		RESIDENTIAL	25/3 Mbps or greater	CAI	1365507287	YES	URBAN	CONSORTIUM	Communications	FIBER	6000	6000
IdentifyRes (or line)Res (or li		COMMUNITY LIBRARY	RD				SERVICEABLE											
Linkow Linkow <thlinkow< th=""> <thlinkow< th=""> <thlinkow< t<="" td=""><td>PA</td><td>UPPER ST CLAIR TWNSHP LIBRARY</td><td>1820 MCLAUGHLIN RUN RD</td><td>UPPER ST CLAIR</td><td>15241</td><td>ALLEGHENY</td><td></td><td>RESIDENTIAL</td><td>25/3 Mbps or greater</td><td>CAI</td><td>1365590077</td><td>YES</td><td>URBAN</td><td>CONSORTIUM</td><td></td><td>FIBER</td><td>6000</td><td>6000</td></thlinkow<></thlinkow<></thlinkow<>	PA	UPPER ST CLAIR TWNSHP LIBRARY	1820 MCLAUGHLIN RUN RD	UPPER ST CLAIR	15241	ALLEGHENY		RESIDENTIAL	25/3 Mbps or greater	CAI	1365590077	YES	URBAN	CONSORTIUM		FIBER	6000	6000
N N	PA		5230 WOLFE DR	PITTSBURGH	15236	ALLEGHENY	NOT BROADBAND	RESIDENTIAL	25/3 Mbps or greater	ENTERPRISE	1365843563	YES	URBAN	CONSORTIUM	Communications	FIBER	6000	6000
NoticeNoti			5000 0500ND	DITIONIDOU	45007	ALLEONENN		DEGIDENTIAL	05 00 141	CATE DODIOC	1005000440	1/50	1100.441	00100071111		51050	0000	6000
Match Lanchevel Stration		SZELWOOD LIBHARY	AVENUE	I TI TABUHGH	15207	ALLEGHENY		I SCHUEN FURL	Loro mouts or greater	ENTERPHILE	1303059448	160	UndAN	JUNSUKIIUM	Business	- IDCrf	3000	0000
The DEEC PAPK ENHANCH SPRIDE LIVE FD DALAG N/T RELORDANDA SPRIDE DATA DA Decor or granter D	PA	ZELIENOPLE PUBLIC LIBRARY	227 SOUTH HIGH ST	ZELIENOPLE	16063	BUTLER	SERVED	RESIDENTIAL	25/3 Mbps or greater	RESIDENTIAL	1084068879	NO	N/A	N/A		N/A	N/A	N/A
Image: Heat of the section o	тх	FRETZ PARK BRANCH	6990 BELT LINE RD	DALLAS	75254	DALLAS		RESIDENTIAL	25/3 Mbps or greater	CAI	1370594791	YES	URBAN	CONSORTIUM		FIBER	10000	10000
Leikent?	тх	POLK-WISDOM BRANCH	7151 LIBRARY LN	DALLAS	75232	DALLAS	NOT BROADBAND	RESIDENTIAL	25/3 Mbps or greater	CAI	1370358161	YES	URBAN	CONSORTIUM	Company Southwestern Bell	FIBER	10000	10000
Image: Note:		LIBRARY					SERVICEABLE								Telephone Company			
Name Str O Str Str< Str Str< Str< Str </td <td></td> <td>BICKLEY LIBRARY</td> <td></td> <td></td> <td></td> <td></td> <td>SERVICEABLE</td> <td></td> <td>N/A</td>		BICKLEY LIBRARY					SERVICEABLE											N/A
POIRD L BRARY POIRD L			ST				SERVICEABLE											N/A
LIBRARY LIBRARY LIBRARY LIBRARY LIBRARY LIBRARY LIBRARY SYSTEM Boddmad, LD Col LIBRARY TX LANE JACKSON LIBRAR, 200 GIRCLE WIN AKE JANGNO N7568 BACPUA SEPNED RESDENTIAL Sch Mage greater RESDENTIAL Sinther Sinther LIBRARY LIBRARY NA NA NA NA NA		PUBLIC LIBRARY					SERVICEABLE											N/A
Image: Strep in the strep	тх		3200 COPPER AVE	EL PASO	79930	EL PASO	SERVED	RESIDENTIAL	25/3 Mbps or greater	RESIDENTIAL	1319805698	YES	URBAN			FIBER	100	100
Image: Constraint of the state of	тх	LAKE JACKSON LIBRARY	250 CIRCLE WAY	LAKE JACKSON	77566	BRAZORIA	SERVED	RESIDENTIAL	25/3 Mbps or greater	RESIDENTIAL	1110316702	YES	URBAN			FIBER	1000	1000
Image: Note of the image: N	TY	IONES BUBLIC L'EDADY	901 C C C C C A	DAVTON	7700-	LIBERTY	SEDVED.	DECIDENTIAL	OF COMPANY AND	DURINGOR	1020574404	NO	N/A		Communications	N/A	N/A	N/A
LIERARY<			ST STE A															N/A N/A
LIBRARY LIBRARY <t< td=""><td></td><td>LIBRARY</td><td></td><td></td><td></td><td></td><td></td><td></td><td></td><td></td><td></td><td></td><td></td><td></td><td></td><td></td><td></td><td>N/A N/A</td></t<>		LIBRARY																N/A N/A
indVARGGNW BIAACH LANE0.005 NUTS ANEUR LANERDGDWYSAVE MUNCHAILLENOT BRADGBAND MUNCHAILLESinterna 		LIBRARY								BUSINESS								3
Image: Note (1) Image: Not														SYSTEM	LLC	(CABLE)		3
Instruct DRIVE DRIVE DRIVE DESCRIPTION DESCRIPTION DRIVE DRIVE DESCRIPTION DRIVE DRIVE <th< td=""><td></td><td></td><td>LANE</td><td></td><td></td><td></td><td>SERVICEABLE</td><td></td><td></td><td></td><td></td><td></td><td></td><td>SYSTEM</td><td>Martinsville</td><td></td><td></td><td>100</td></th<>			LANE				SERVICEABLE							SYSTEM	Martinsville			100
VA Charlense Electricity and STREET Stote Durk Street ALEXANDRIA 22304 ALEXANDRIA Stote Durk SERVICABLE Reside Link Stote Durk Servicable CAI 1000463457 YES URBAN UBPANT USSTEM OCOMPIT COMMUNICABLE PBER SERVICABLE Stote Durk SERVICABLE Reside Link 253 Mbps or greater CAI 1000463427 YES URBAN UBPANT USSTEM COMPATING Durk SERVICABLE Operating Link Stote Time Communication Stote Time Compating Link	•••	OLOVEN HILL LIBRARY	DRIVE	MIDEOTHIAN	23112	SHEALENFIELD	SERVICEABLE	I SCHUEN FURL	Loro mouts or greater		1000140000	160	UndAN	SYSTEM	Business	- IDCrf	.00	100
Image: Note:	VA	CHARLES E. BEATLEY, JR. CENTRAL LIBRARY		ALEXANDRIA	22304	ALEXANDRIA		RESIDENTIAL	25/3 Mbps or greater	CAI	1003623946	YES	URBAN		COGENT	FIBER	500	500
Image: Street in the															NS, INC. dba PSINet, Inc.			
VA GREENBREH LIBRARY STATUD VI:12 V/LCU OHESAPEAKE 23330 OHESAPEAKE SERVICEALE RESIDENTIAL 25.3 Mbgs or greater CAI 1005/78780 YES URBARY USA VIRAN UBRARY USA OUD VA OCULIMBA RIKE LIBRARY AVALITER RED DO SERVICEAL ARLINGTON SCIENTIAL SERVICEAL RESIDENTIAL 25.3 Mbgs or greater CAI 1005/78780 YES UBRARY USA VIRAN NA SCI Mbgs or greater RSIDENTIAL </td <td>VA</td> <td></td> <td></td> <td>BRISTOL</td> <td>24201</td> <td>BRISTOL</td> <td></td> <td>RESIDENTIAL</td> <td>25/3 Mbps or greater</td> <td>CAI</td> <td>1000408427</td> <td>YES</td> <td>URBAN</td> <td></td> <td>Communications</td> <td></td> <td>1000</td> <td>1000</td>	VA			BRISTOL	24201	BRISTOL		RESIDENTIAL	25/3 Mbps or greater	CAI	1000408427	YES	URBAN		Communications		1000	1000
Image: Note of the state of the st	VA	GREENBRIER LIBRARY		CHESAPEAKE	23320	CHESAPEAKE		RESIDENTIAL	25/3 Mbps or greater	CAI	1005776766	YES	URBAN		Cox Virginia	FIBER	1000	1000
Image: Number Sector Value Number Sector	VA	COLUMBIA PIKE LIBRARY	816 SOUTH	ARLINGTON	22204	ARLINGTON	NOT BROADBAND	RESIDENTIAL		CAI	1004215430	NO	N/A			N/A	N/A	N/A
RD. RD. <td>VA</td> <td></td> <td>3698</td> <td>FISHERSVILLE</td> <td>24459</td> <td>AUGUSTA</td> <td></td> <td>RESIDENTIAL</td> <td>25/3 Mbps or greater</td> <td></td> <td>1003083526</td> <td>YES</td> <td>RURAL</td> <td></td> <td>LUMOS Networks</td> <td>FIBER</td> <td>200</td> <td>200</td>	VA		3698	FISHERSVILLE	24459	AUGUSTA		RESIDENTIAL	25/3 Mbps or greater		1003083526	YES	RURAL		LUMOS Networks	FIBER	200	200
In procession in the international of the international control of the internation control of the international control of the inter			RD.	COMPLETE	0	COMMISSION	SERVED	DEPIDENT	05/2 Mbr		1000080407	VEP	BUDA		INC	EIREP	200	200
		REGIONAL LIBRARY	STREET	SOVINGTON	24426	SovindiUN	GENVED	I COLDEN (DIL	Loro mups or greater	COLDER TIME	1000080407	150	NORAL	LIDNART	Inc	- 10CM		300

APPENDIX I - PLS, FCC, and E-Rate Data

STABR	LIBNAME	ADDRESS	CITY	ZIP	CNTY	FCC/BROADBAND STATUS	FCC/BROADBAND TYPE	FCC/SPEED	FCC/BUILDING TYPE	FCC/LOCATION ID	E-RATE PARTICIPANT (FY22)	USAC LOCALE CATEGORY	APPLICATION TYPE	INTERNET SERVICE PROVIDER	CONNECTION TYPE	DOWNLOAD SPEED (MBPS)	UPLOAD SPEED (MBPS)
VA	MAUDE LANGHORNE NELSON LIBRARY	209 E. CAWSON STREET	HOPEWELL	23860	HOPEWELL	SERVED	RESIDENTIAL	25/3 Mbps or greater	BUSINESS	1000293283	YES	URBAN	LIBRARY SYSTEM	Comcast Business Communications	COPPER (CABLE)	300	300
WA	NORTH BONNEVILLE COMMUNITY LIBRARY	214 CBD MALL	NORTH BONNEVILLE	98639	SKAMANIA	NO LOCATION DATA	RESIDENTIAL	25/3 Mbps or greater	NO LOCATION DATA	NO LOCATION DATA	YES	RURAL	LIBRARY SYSTEM	WAVEDIVISION HOLDINGS, LLC	FIBER	50	50
WA	UNIONTOWN BRANCH LIBRARY	110 S MONTGOMERY	UNIONTOWN	99179	WHITMAN	NO LOCATION DATA	RESIDENTIAL	25/3 Mbps or greater	NO LOCATION DATA	NO LOCATION DATA	YES	RURAL	LIBRARY SYSTEM	FIRST STEP INERNET, LLC.	FIBER	100	100
WA	COLTON BRANCH LIBRARY	706 BROADWAY	COLTON	99113	WHITMAN	NOT BROADBAND SERVICEABLE	RESIDENTIAL	25/3 Mbps or greater	CAI	1288934937	YES	RURAL	LIBRARY SYSTEM	FIRST STEP INERNET, LLC.	FIBER	100	100
WA	LOPEZ ISLAND LIBRARY	2225 FISHERMAN BAY RD	LOPEZ ISLAND	98261	SAN JUAN	NOT BROADBAND SERVICEABLE	RESIDENTIAL	25/3 Mbps or greater	CAI	1089296754	YES	RURAL	CONSORTIUM	CenturyLink CenturyTel of Washington, Inc.	Copper (Ethernet)	1000	1000
WA	SEQUIM BRANCH LIBRARY	630 N. SEQUIM AVENUE	SEQUIM	98382	CLALLAM	NOT BROADBAND SERVICEABLE	RESIDENTIAL	25/3 Mbps or greater	CAI	1048383297	YES	RURAL	LIBRARY SYSTEM	WAVEDIVISION HOLDINGS, LLC	FIBER	1000	1000
WA	ODESSA PUBLIC LIBRARY	21 E. FIRST STREET	ODESSA	99159	LINCOLN	NOT BROADBAND SERVICEABLE	RESIDENTIAL	25/3 Mbps or greater	CAI	1042970603	NO	N/A	N/A	N/A	N/A	N/A	N/A
WA	GRANDVIEW LIBRARY	500 W. MAIN STREET	GRANDVIEW	98930	YAKIMA	NOT BROADBAND SERVICEABLE	RESIDENTIAL	25/3 Mbps or greater	CAI	1305901145	NO	N/A	N/A	N/A	N/A	N/A	N/A
WA	PULLMAN (NEILL) PUBLIC LIBRARY	210 N GRAND AVE	PULLMAN	99163	WHITMAN	SERVED	RESIDENTIAL	25/3 Mbps or greater	BUSINESS	1288949404	NO	N/A	N/A	N/A	N/A	N/A	N/A
WA	NORTH FORK LIBRARY	7506 KENDALL RD	MAPLE FALLS	98266	WHATCOM	SERVED	RESIDENTIAL	25/3 Mbps or greater	BUSINESS	1310183849	NO	N/A	N/A	N/A	N/A	N/A	N/A
WA	BURLINGTON PUBLIC LIBRARY	820 EAST WASHINGTON AVENUE	BURLINGTON	98233	SKAGIT	SERVED	RESIDENTIAL	25/3 Mbps or greater	RESIDENTIAL	1312962225	NO	N/A	N/A	N/A	N/A	N/A	N/A
wv	WILLIAMSON PUBLIC LIBRARY	78 E 2ND AVE	WILLIAMSON	25661	MINGO	NOT BROADBAND SERVICEABLE	RESIDENTIAL	25/3 Mbps or greater	CAI	1016652216	YES	RURAL	CONSORTIUM	FRONTIER WEST VIRGINIA INC.	FIBER	500	500
wv	RITCHIE COUNTY PUBLIC LIBRARY	608 E. MAIN ST.	HARRISVILLE	26362	RITCHIE	NOT BROADBAND SERVICEABLE	RESIDENTIAL	25/3 Mbps or greater	CAI	1029891568	YES	RURAL	CONSORTIUM	FRONTIER WEST VIRGINIA INC.	FIBER	500	500
wv	GALLAHER VILLAGE	368 NORWAY AVE.	HUNTINGTON	25705	CABELL	NOT BROADBAND SERVICEABLE	RESIDENTIAL	25/3 Mbps or greater	CAI	1296378874	YES	URBAN	CONSORTIUM	FRONTIER WEST VIRGINIA INC.	FIBER	500	500
wv	MORGANTOWN PUBLIC LIBRARY	373 SPRUCE STREET	MORGANTOWN	26505	MONONGALIA	NOT BROADBAND SERVICEABLE	RESIDENTIAL	25/3 Mbps or greater	CAI	1298895048	YES	URBAN	CONSORTIUM	FRONTIER WEST VIRGINIA INC.	FIBER	500	500
wv	KANAWHA COUNTY PUBLIC LIBRARY	123 CAPITOL ST.	CHARLESTON	25301	KANAWHA	NOT BROADBAND SERVICEABLE	RESIDENTIAL	25/3 Mbps or greater	CAI	1062976090	YES	URBAN	LIBRARY SYSTEM	LUMOS NETWORKS INC	FIBER	1000	1000
wv	NITRO PUBLIC LIBRARY	1700 PARK AVE.	NITRO	25143	KANAWHA	NOT BROADBAND SERVICEABLE	RESIDENTIAL	25/3 Mbps or greater	CAI	1063028721	YES	URBAN	LIBRARY SYSTEM	LUMOS NETWORKS INC	FIBER	1000	1000
wv	PIEDMONT PUBLIC LIBRARY	1 CHILDS AVENUE	PIEDMONT	26750	MINERAL	NOT BROADBAND SERVICEABLE	RESIDENTIAL	25/3 Mbps or greater	CAI	1139247571	YES	RURAL	CONSORTIUM	FRONTIER WEST VIRGINIA INC.	FIBER	500	500
wv	SUTTON PUBLIC LIBRARY	500 MAIN STREET	SUTTON	26601	BRAXTON	SERVED	RESIDENTIAL	25/3 Mbps or greater	RESIDENTIAL	1084242036	YES	RURAL	CONSORTIUM	FRONTIER WEST VIRGINIA INC.	FIBER	500	500
wv	CHARLES W. GIBSON PUBLIC LIBRARY	105 EAST MAIN STREET	BUCKHANNON	26201	UPSHUR	SERVED	RESIDENTIAL	25/3 Mbps or greater	RESIDENTIAL + BUSINESS	1061564730	YES	RURAL	CONSORTIUM	FRONTIER WEST VIRGINIA INC.	FIBER	500	500
wv	RALEIGH COUNTY PUBLIC LIBRARY	221 N. KANAWHA ST.	BECKLEY	25801	RALEIGH	SERVED	RESIDENTIAL	25/3 Mbps or greater	BUSINESS	1316852585	YES	URBAN	CONSORTIUM	FRONTIER WEST VIRGINIA INC.	FIBER	500	500